### **Connector Types** Marquam Hill Green Ribbon Committee Meeting #2 March 13, 2019



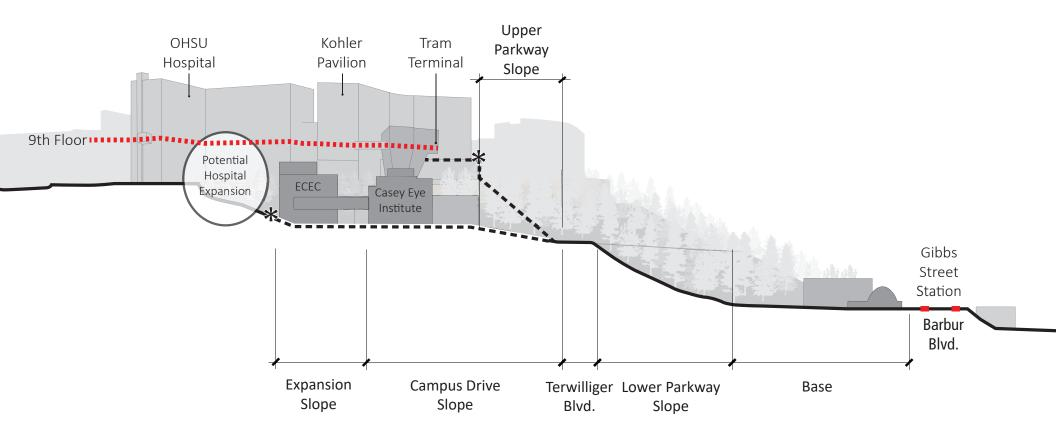
Marquam Hill Green Ribbon Committee | Preliminary Analysis of Connector Types

### Agenda

- 4:02 4:20 Public Comment
- 4:20 4:30 Refined Goals & Criteria
- 4:30 5:30 Previous Studies & Preliminary Analysis of Connector Types
- 5:30 5:58 Connector Type Discussion

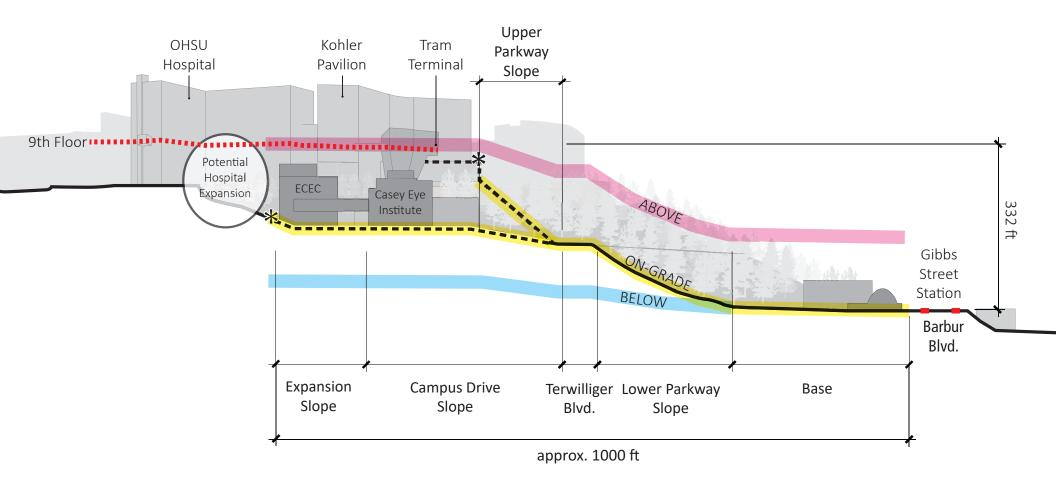


# Marquam Hill Connector





## Marquam Hill Connector






Pathway Elevated Pathway Bridge + Elevators Funicular/Inclined Elevator Tunnel + Elevators Escalator/Moving Walkway Aerial Tram Gondola Shuttle Bus Roadway At-Grade Crossing Roadway Undercrossing



# Pathway

### **Precedents**





# Pathway

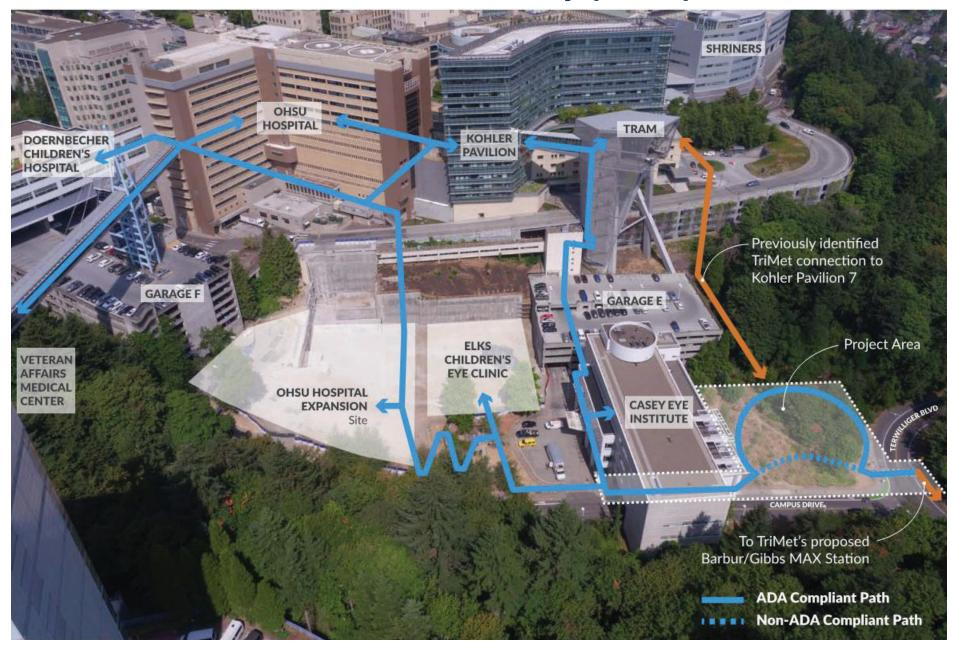
### **Precedents**





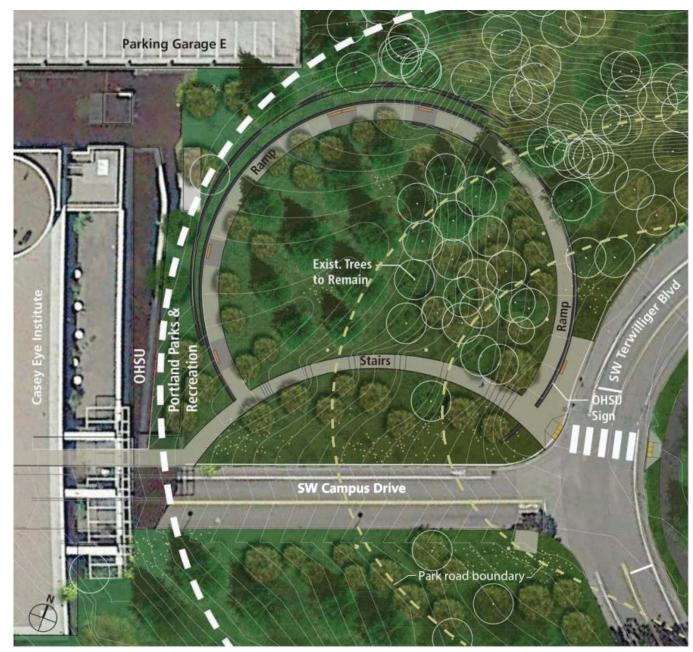
Marquam Hill Green Ribbon Committee | Preliminary Analysis of Connector Types

### **OHSU Safe and Accessible Pathway (2018)**





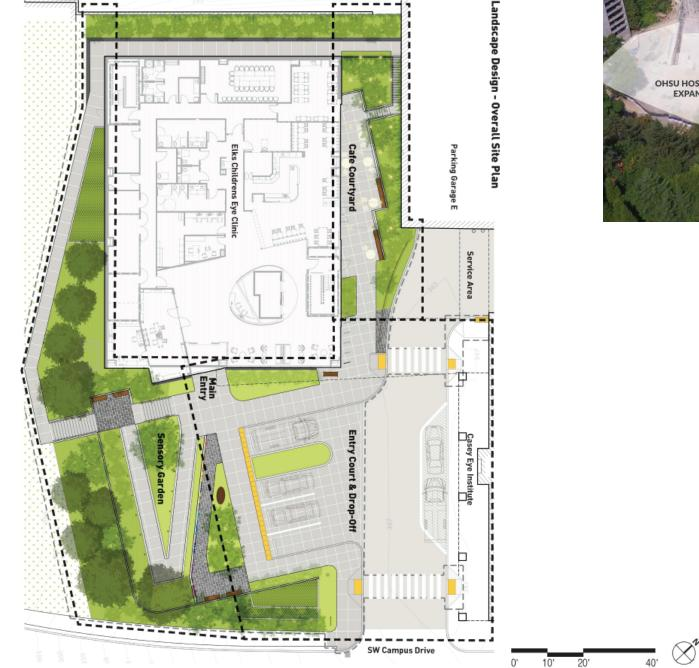
### **OHSU Safe and Accessible Pathway (2018)**
















### **Elevated Pathway**

#### **Precedents**





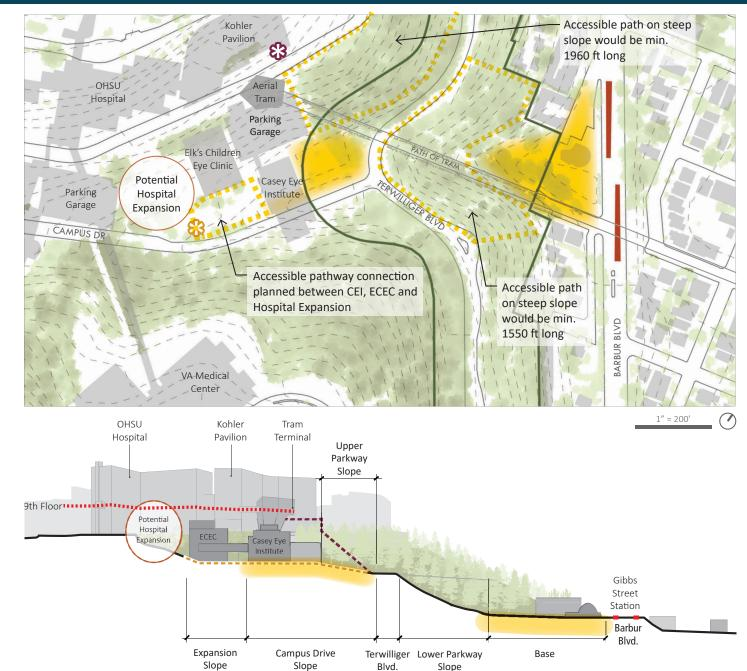




Marquam Hill Green Ribbon Committee | Preliminary Analysis of Connector Types

### Pathway + Elevated Pathway

#### <u>Plan</u>







#### **Precedents**












Marquam Hill Green Ribbon Committee | Preliminary Analysis of Connector Types

#### **Precedents**





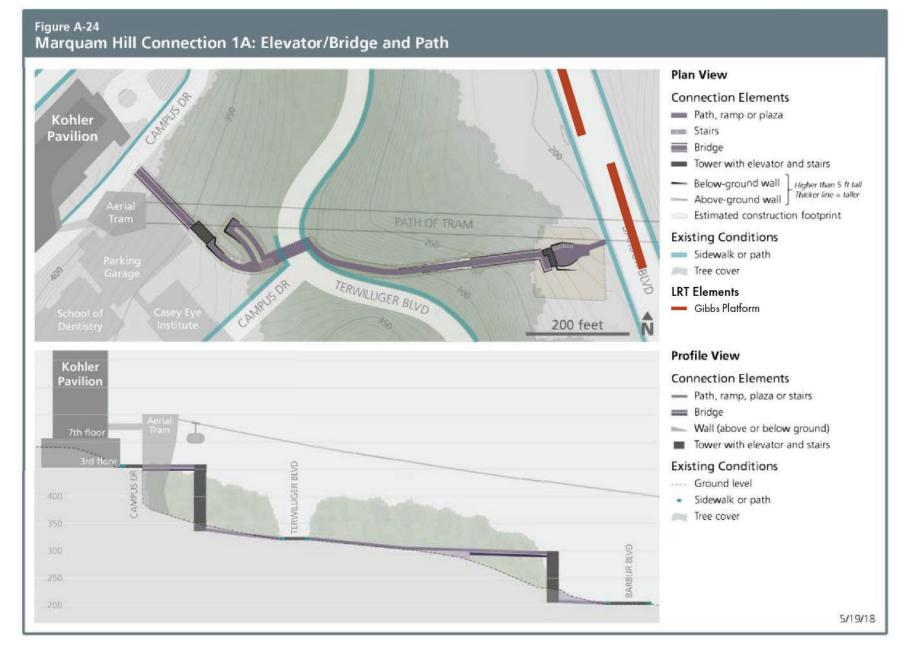
#### **Precedents**







### **DEIS - Option 1A (2016-18)**





#### <u>Plan</u>







# Funicular/Inclined Elevator

#### **Precedents**





# Funicular/Inclined Elevator

#### **Precedents**





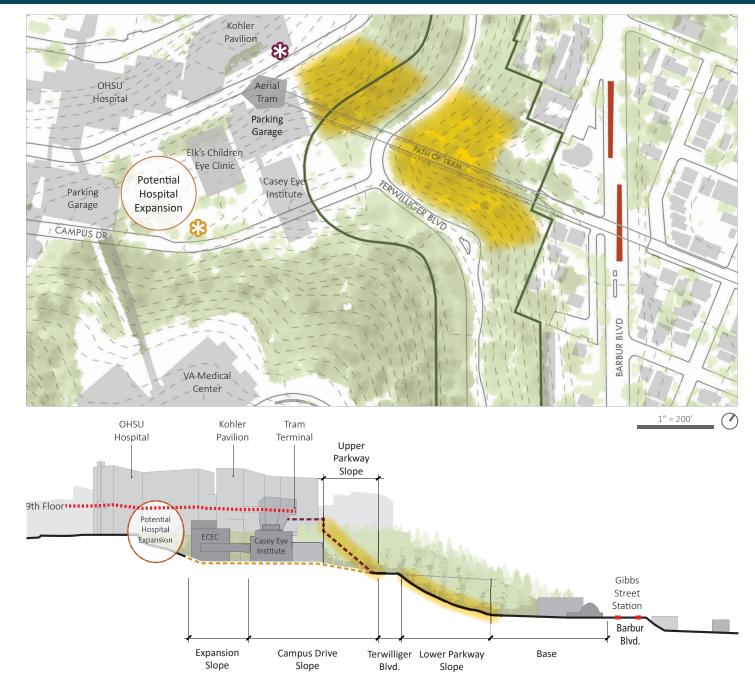






### Funicular/Inclined Elevator

#### <u>Plan</u>








### Tunnel + Elevators

#### **Precedents**










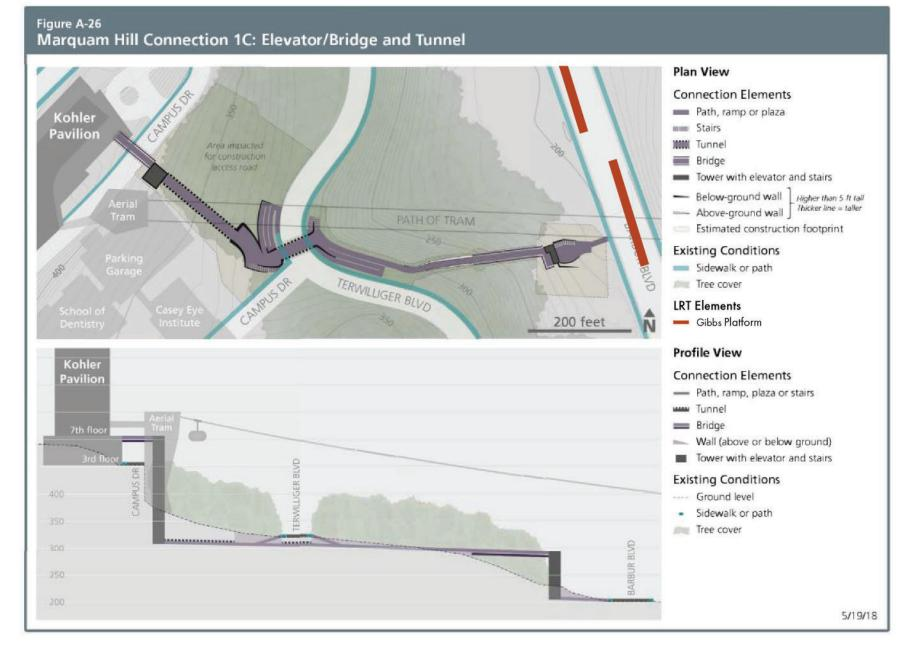
### Tunnel + Elevators

#### **Precedents**





### DEIS - Option 1C (2016-18)





### **DEIS - Option 2 (2016-18)**

#### Figure A-27

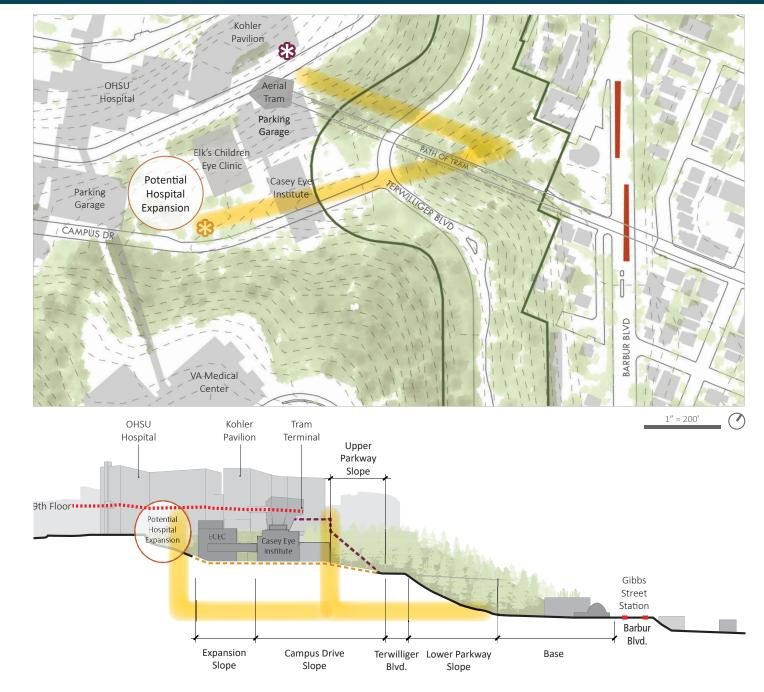
Marguam Hill Connection 2: Full Tunnel





### Tunnel + Elevators

### <u>Plan</u>







# Escalator/Moving Walkway

#### **Precedents**





# Escalator/Moving Walkway

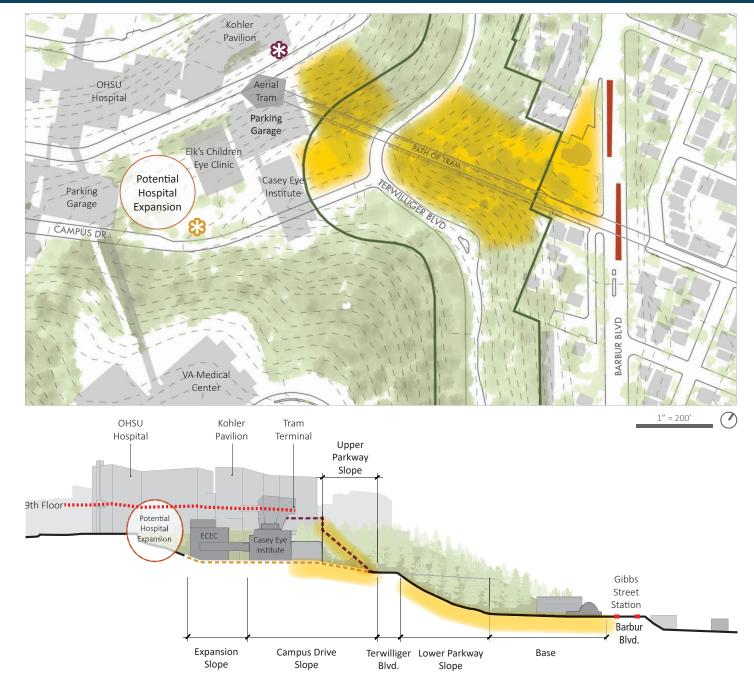
### **Precedents**





## Escalator/Moving Walkway

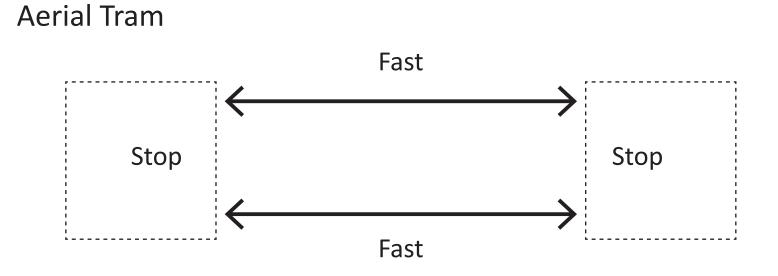
#### <u>Plan</u>



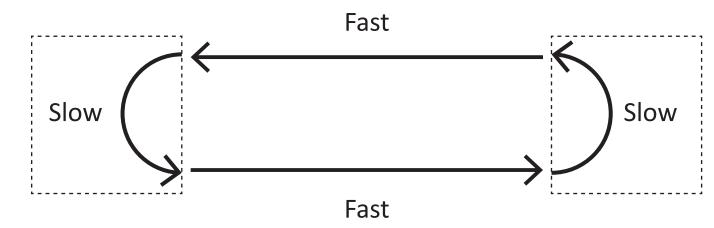




### Aerial Tram vs. Gondola



Gondola





# Aerial Tram

### **Precedents**



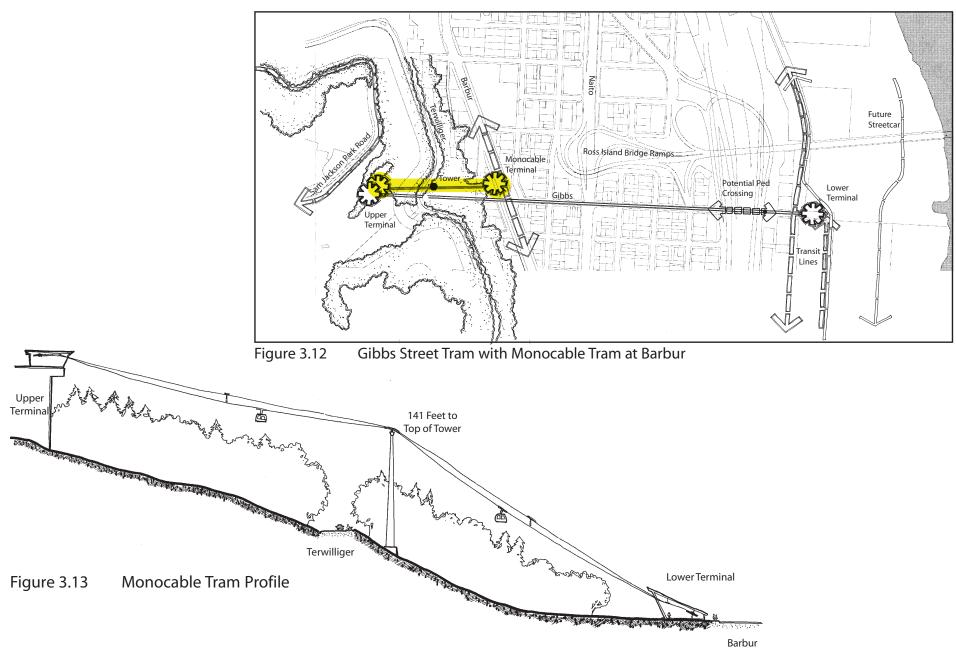






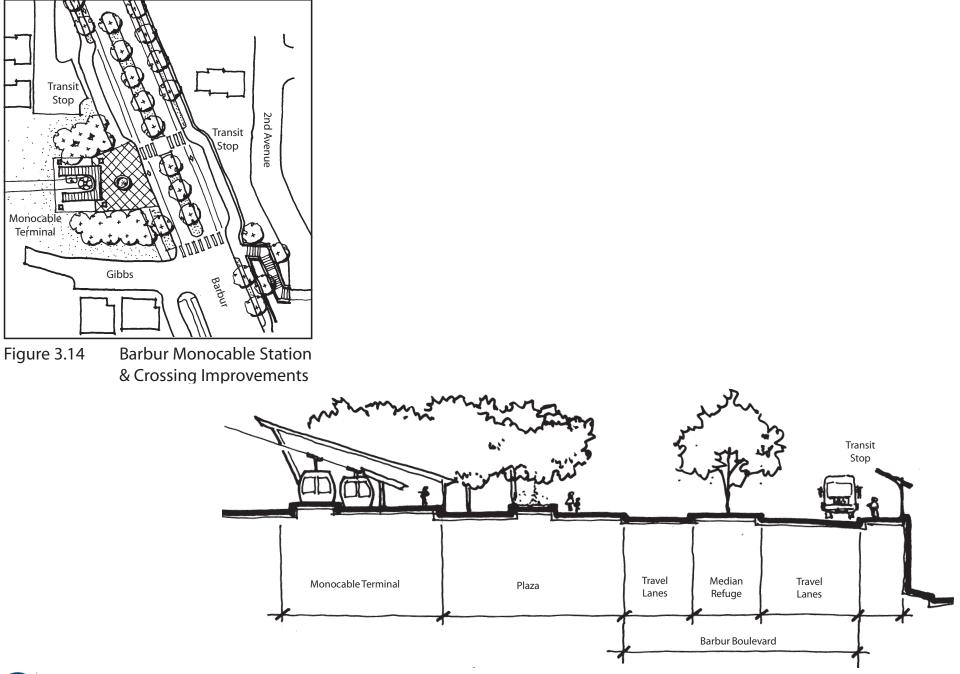


### Marquam Hill-North Macadam Connector Report (2002)





### Marquam Hill-North Macadam Connector Report (2002)





Marquam Hill Green Ribbon Committee | Preliminary Analysis of Connector Types

### Gondola

#### **Precedents**





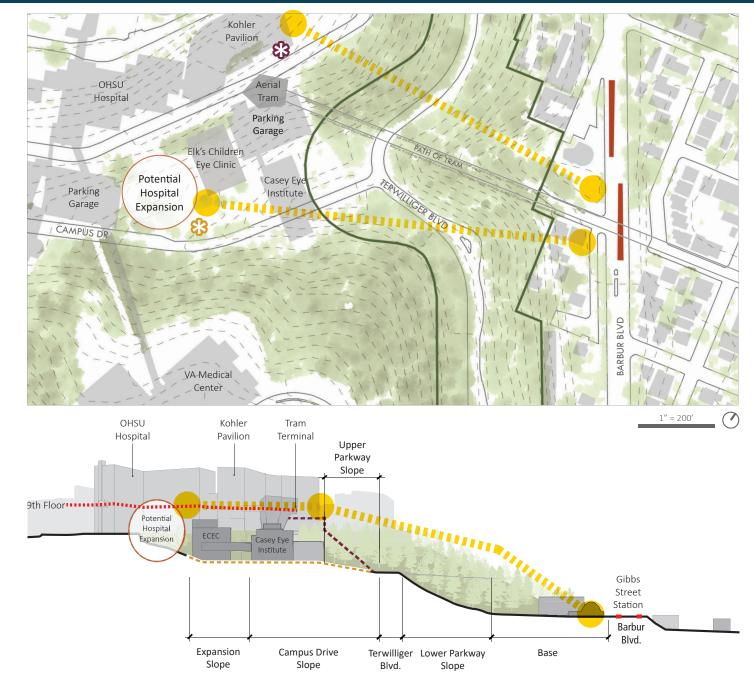






### Aerial Tram + Gondola

#### <u>Plan</u>







# Shuttle Bus


#### **Precedents**





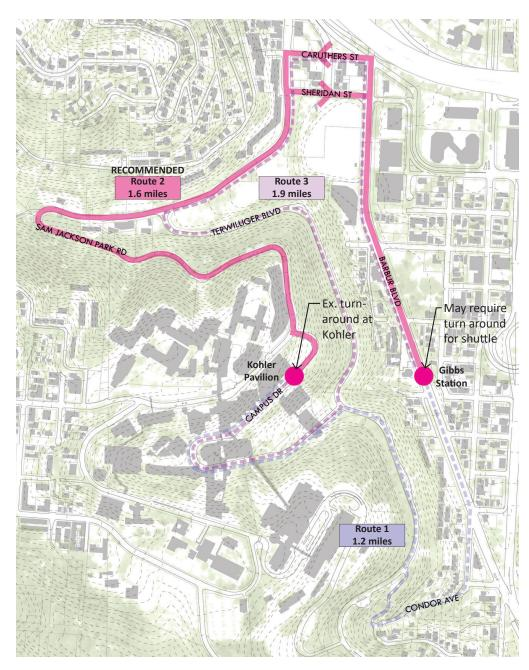
## Shuttle Bus


#### **Precedents**





### Shuttle Bus





Kohler Pavilion Terminus



Gibbs Station Terminus



## Roadway At-Grade Crossing

#### **Precedents**

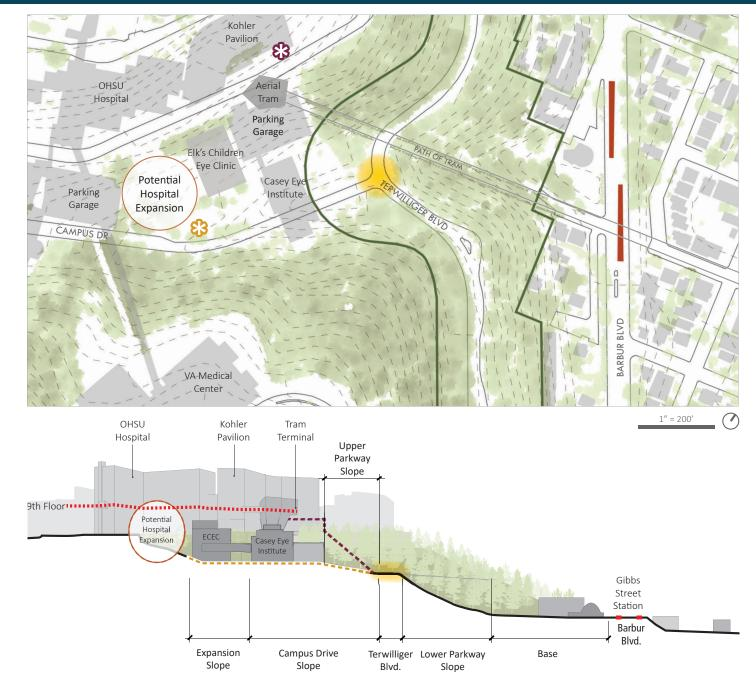




Marquam Hill Green Ribbon Committee | Preliminary Analysis of Connector Types

### Roadway At-Grade Crossing

#### <u>Plan</u>







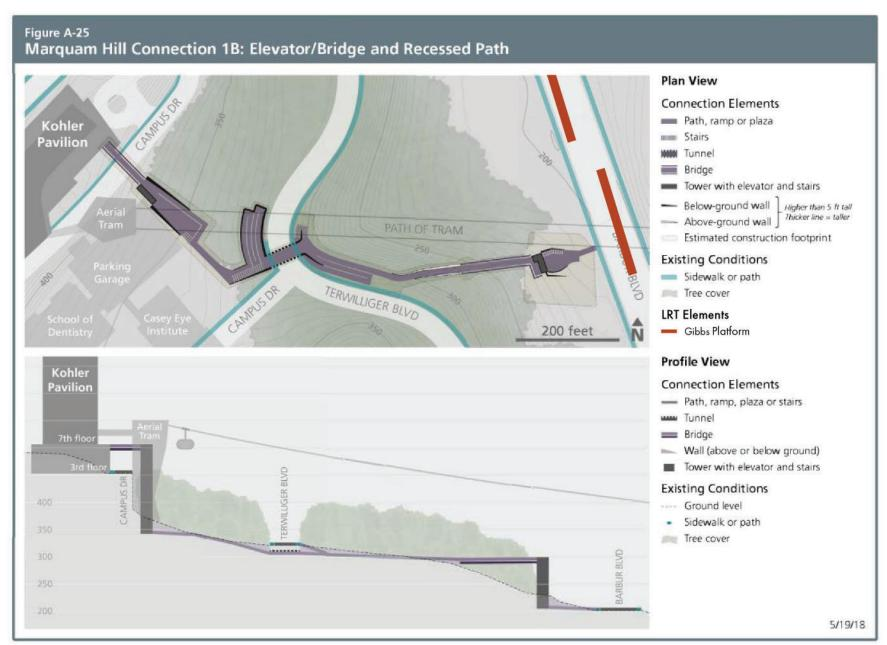
# Roadway Undercrossing

#### **Precedents**



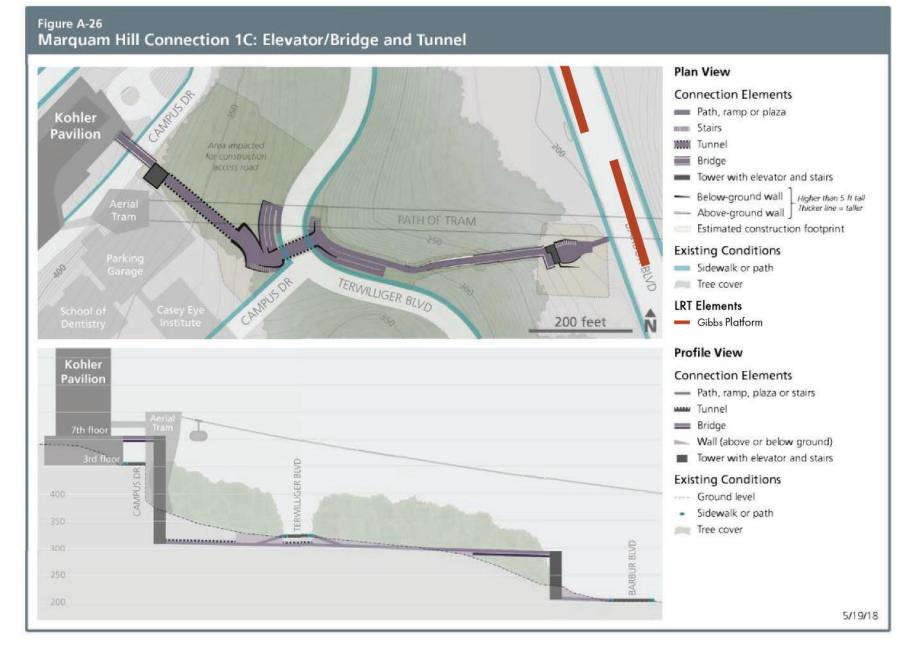


### DEIS - Option 1B (2016-18)





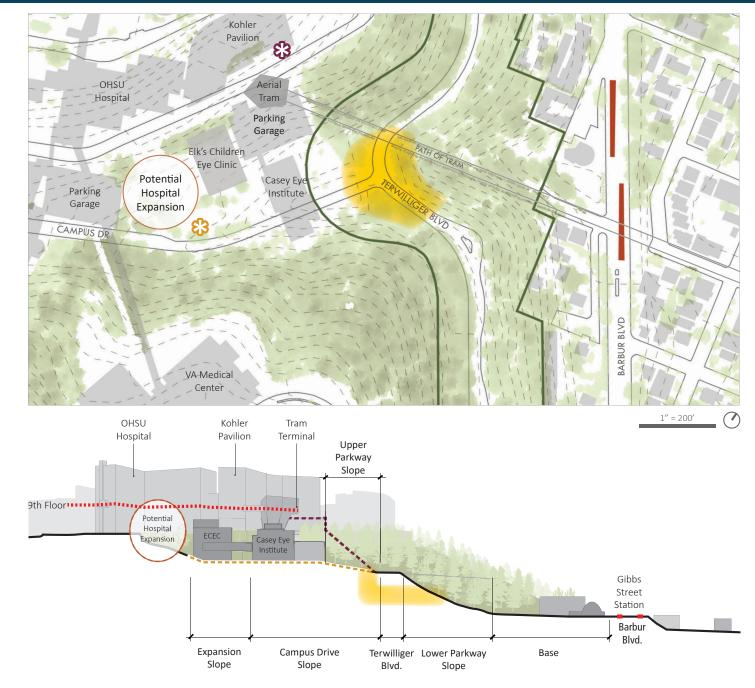
### DEIS - Option 1C (2016-18)





### Roadway Undercrossing

#### <u>Plan</u>







## Roadway Overcrossing

#### **Precedents**







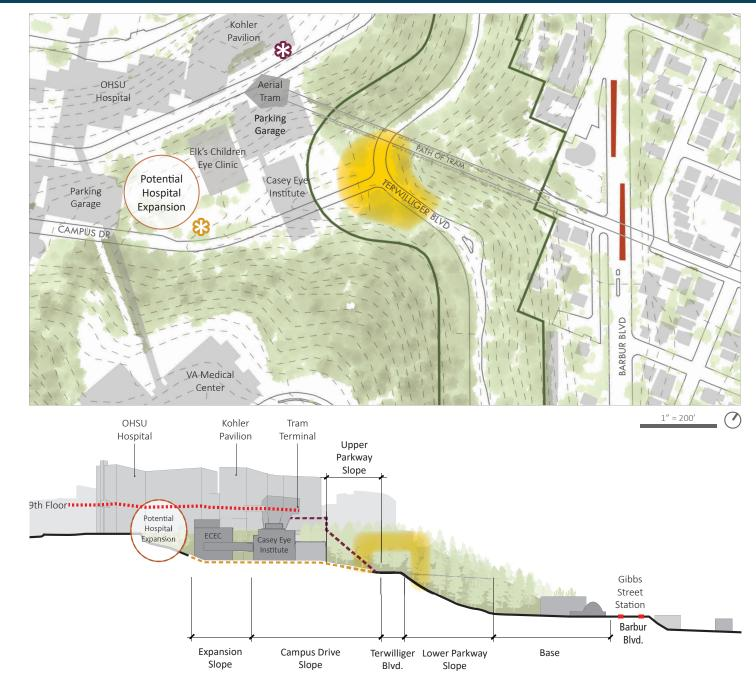




Marquam Hill Green Ribbon Committee | Preliminary Analysis of Connector Types

# Roadway Overcrossing

#### <u>Plan</u>







# Working Group Feedback

CONNECTOR TYPE	OVERALL LEVEL OF INTEREST	OPPORTUNITIES	CHALLENGES
Non-mechanical			
Pathway	High	Match SW trails & Parkway aesthetics, low complexity & cost	Steep slopes, not appropriate as primary route for entire distance
Elevated Pathway	Low	Unique relationship to surroundings	Steep slopes & cost efficiency, not appropriate as primary route for entire distance

#### Mechanical

Bridge + Elevators	High	Design variety, potential for views	Visibility of structure, cost efficiency
Funicular/Inclined Elevator	High/Medium	Relatively high speed, new type of connection in Portland, potential for views	New technology for operations & maintenance, station area footprint
Tunnel + Elevators	Medium/Mixed	Weather protection, may include moving walkways, etc.	Constructibility & geotechnical conditions, cost efficiency, connection to Parkway
Escalator/Moving Walkway	Low/Mixed	High capacity, low physical effort, continuous	Accessibility, maintenance, weather protection
Aerial Tram	Low/Mixed	High capacity & speed, potentially low impact to Parkway	Fixed capacity, cost efficiency
Gondola	Low	High capacity & speed, potentially low impact to Parkway	Accessibility, cost efficiency
Shuttle Bus	Low	Uses existing roadway network, low impact to Parkway	Circuitous route & anticipated travel time. Not appropriate for primary route

#### **Terwilliger Crossing**

Roadway At-Grade Crossing	High	Access to Parkway trails & bus stops, low complexity & cost	Intersection operations
Roadway Undercrossing	High/Medium	Continuous connection across Terwilliger	Impacts to Parkway, access to Parkway trails & bus stops
Roadway Overcrossing	Low	Continuous connection across Terwilliger	Visual impact to Parkway, access to Parkway trails & bus stops



### **Connector Types** Marquam Hill Green Ribbon Committee Meeting #2 March 13, 2019



Marquam Hill Green Ribbon Committee | Preliminary Analysis of Connector Types