

HB 2017 Transit Advisory Committee

May 18, 2018

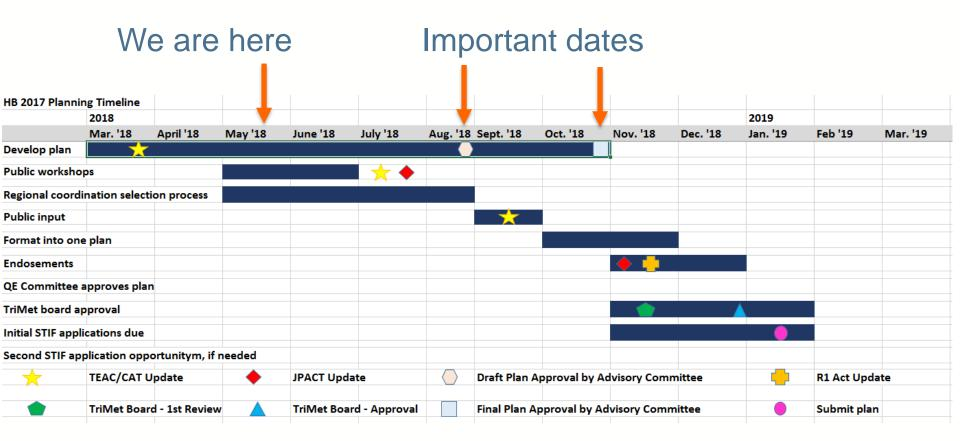


Meeting Agenda

Welcome & Introductions	2 min.
Agenda & Timeline	3 min.
Public Comment	15 min.
High Poverty/Equity Definition Discussion	30 min.
Regional Coordination Selection Process	20 min.
Transit 101	20 min.
Public Workshop Reminder	2 min.



HB2017 Planning Timeline



3



Public Comment





High Percentage Poverty

Prior Meetings

- Reviewed several means of viewing poverty
 - Various percentages
 - Raw numbers
 - People per acre
- Requests
 - Destinations
 - Level of service overlay
 - Education centers
 - Senior and disabled services



Equity Index

Four step process

- 1. Use 10 factor analysis to determine where high concentrations of poverty are located
- 2. Determine destinations for high poverty origins
 - i. Employment iv. Senior and disabled services
 - ii. Schools/Colleges
 - iii. Grocery stores
- 3. Overlay the existing TriMet network to determine what connections aren't served or are underserved (discuss transfers)
- 4. Any unserved/under served connections will be considered "connections of special concern"



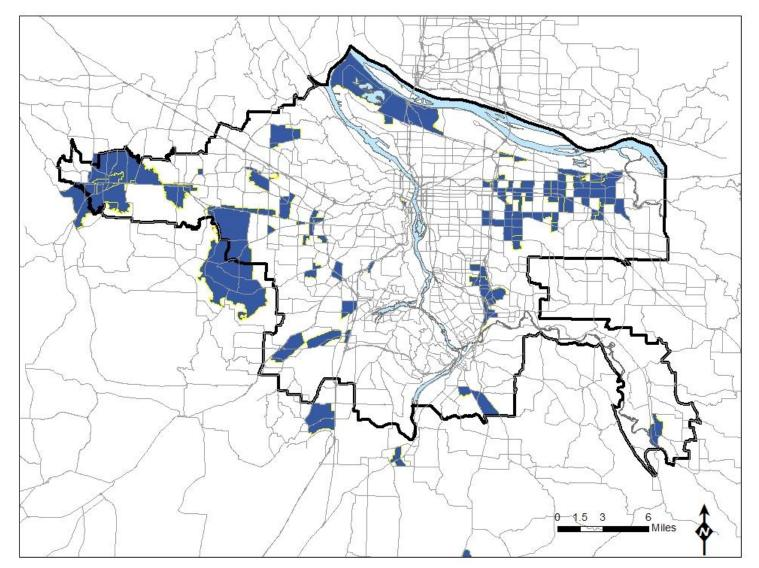
Equity Index

10 factor analysis

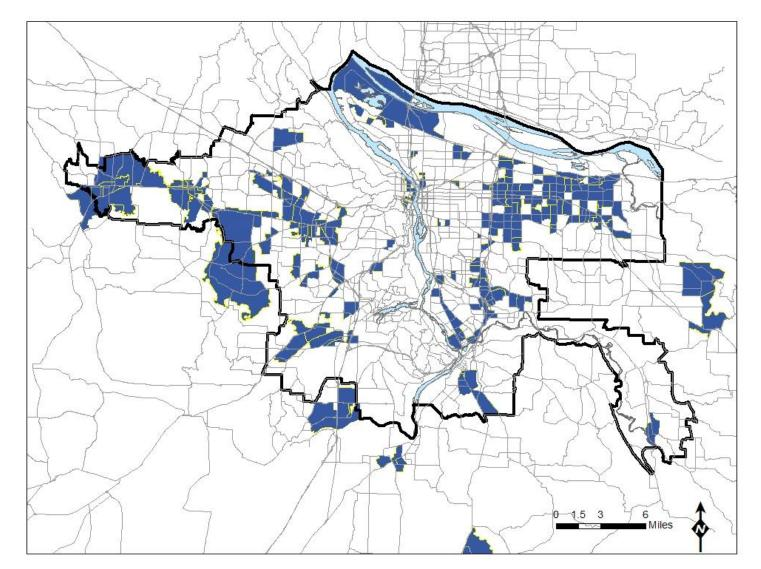
- People of color
- Limited English proficiency
- Youth population
- Limited vehicle access
- Affordable housing units

- Low income population (200% of fed. pov. Level)
- Senior population
- People with disabilities
- Low & medium wage jobs
- Key retail/human/ social services

T R I 6 M F T Top 20% Highest Scoring Census Blocks

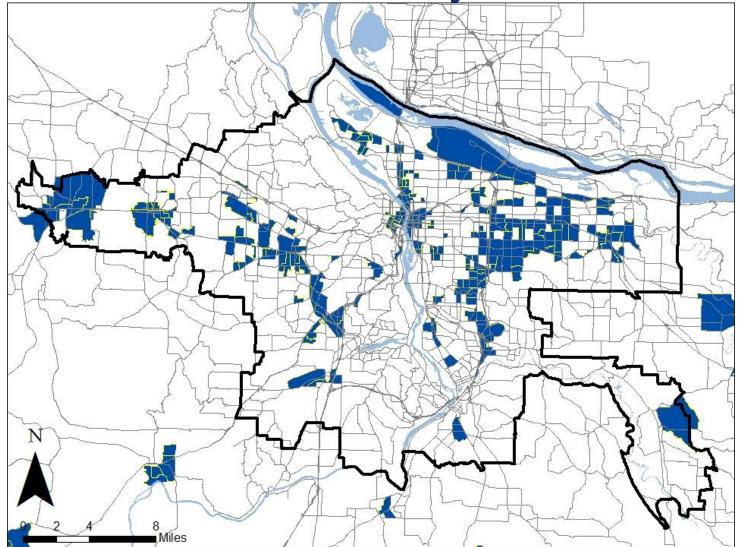


T R I 6 M F T Top 25% Highest Scoring Census Blocks



T R I 6 M F T Census Blocks where People Earn Less than 40% of Federal Poverty Level

10



Many of the same block groups appear in all analyses conducted

Areas where people earn 200% of poverty

Legend

artertal

Low income percent groups

Percent of residents earning less than 200% of Federal Poverty Rate

8

Miles

0% - 25%
25.1% - 30%
30.1% - 35%
35.1% - 40%
40.1% - 45%
45.1% - 50%
50.1% - 70%
70.1% - 100%
TriMet Transit District Boundary

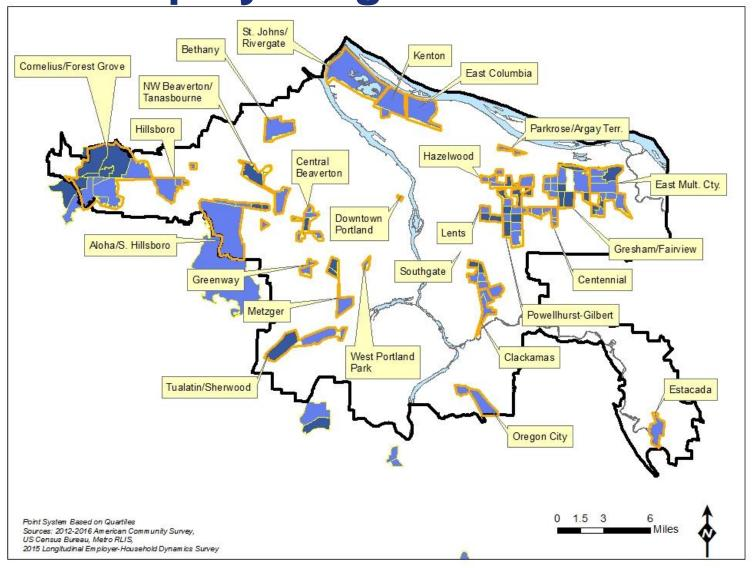


12

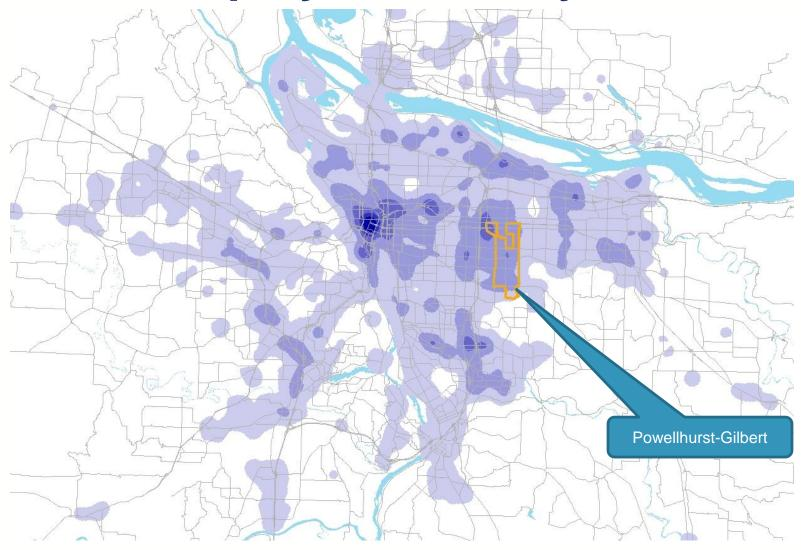


Decision Point: What is our Equity Map?

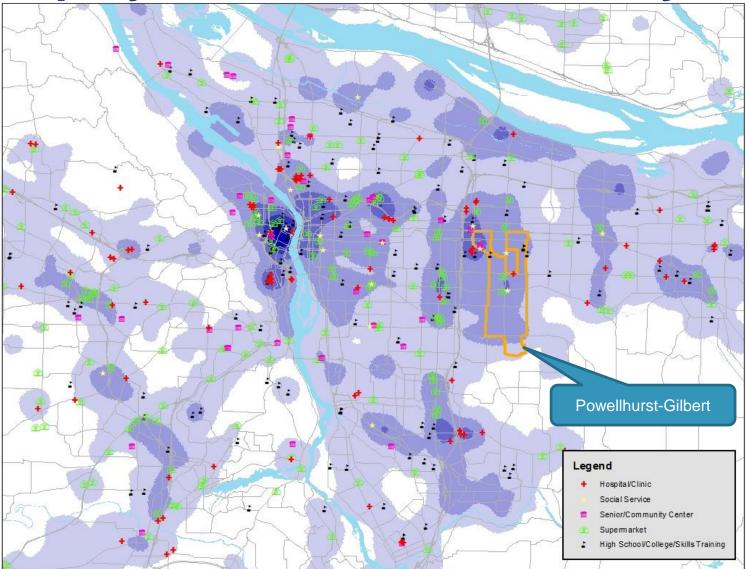




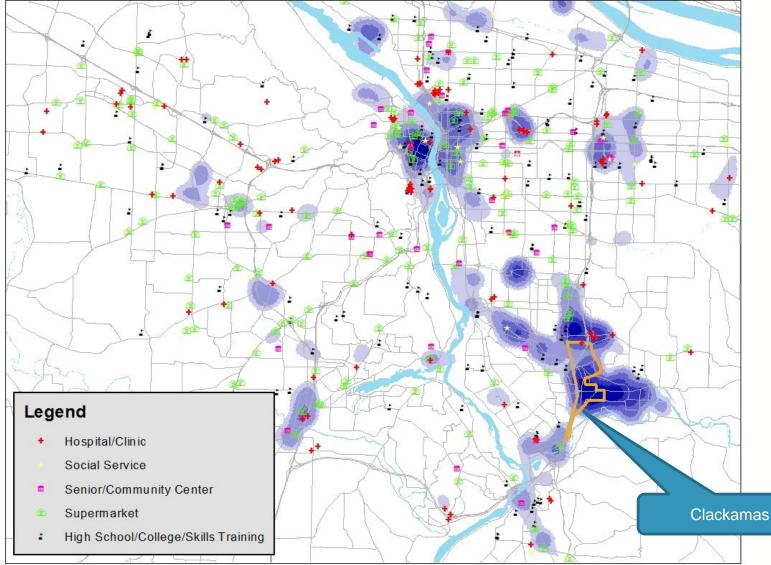
TRI 6 MET Employment Analysis



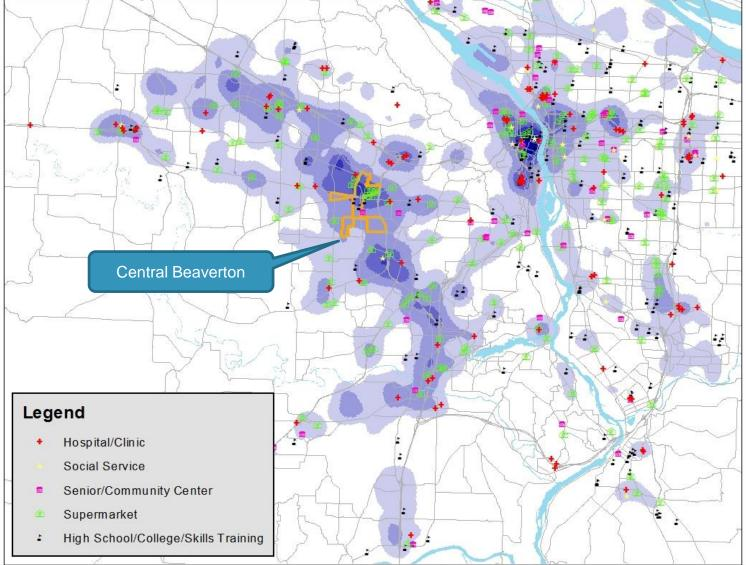
T R I @ M F T Employment/Destination Analysis



TRIMMET Employment/Destination Analysis

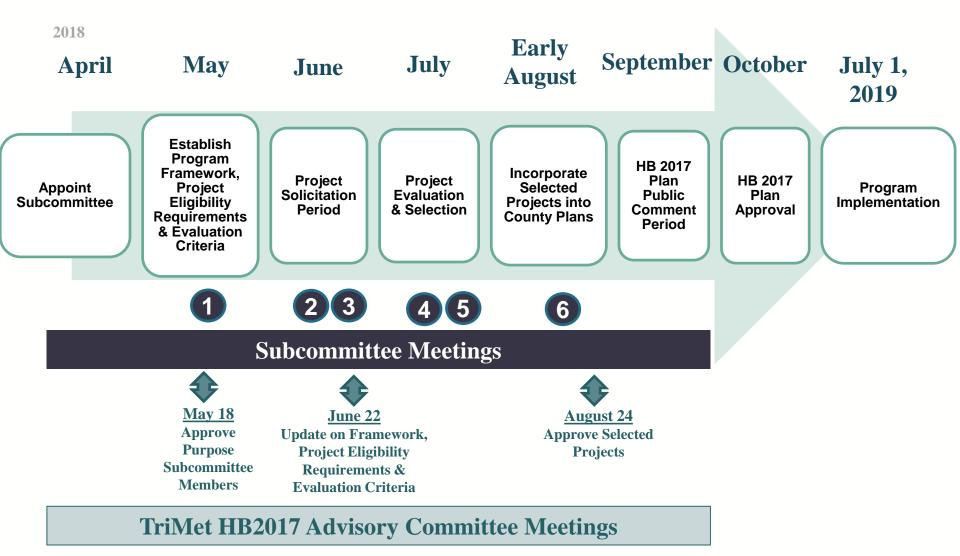


TRIMMET Employment/Destination Analysis





Draft Regional Coordination Selection Process & Timeline



TRI 6 MET Approval of Regional Coordination Subcommittee

Subcommittee

- Members:
 - Andrew Singelakis, Director, Land Use and Transportation, Washington County
 - Deanna Palm, Executive Director, Hillsboro Chamber of Commerce
 - Teresa Christopherson, Administrative Services Manager, Clackamas County Social Services Division
 - Kelly Brooks, Assistant City Manager, City of Milwaukie
 - Jessica Berry, Senior Transportation Planner, Multnomah County
 - Francesca Patricolo, Transportation Planner, City of Portland
 - Andre Petett, Managing Director, Aptly Focused
 - Christine Lau, Chief Operating Officer, Asian Health and Service Center



Transit 101

Michelle Poyourow Senior Associate Jarrett Walker + Associates



Updates

Public Workshops

- 4 Workshops (6:00 p.m. to 8:30 p.m.)
 - Clackamas County May 23rd, Milwaukie HS
 - North/Northeast Portland May 24th, SEI
 - East Portland/East Multnomah County June 6th, IRCO
 - Washington County June 7th, Hillsboro Civic Ctr.
- IRCO subcontracting with other groups
 - Centro Cultural
- SEI

• POIC

- Elders in Action
- Ride Connection
- NAYA
- Online survey trimet.org/futureservice
- General Manager listening sessions



Next Meeting: June 22nd

Agenda

- Results from online survey and public workshops
- Funding ratios discussion
- Content presentation
 - Electric bus
 - Speed & reliability
 - Capacity
 - Fares
 - Safety & Security